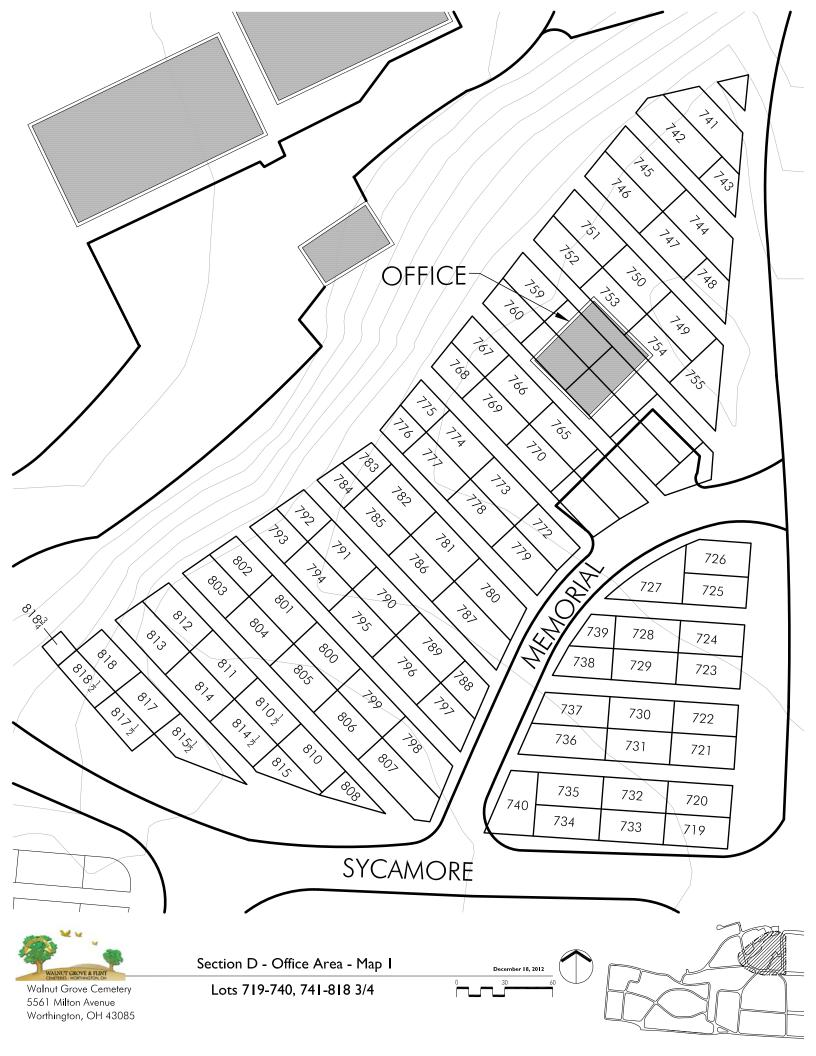




Overall

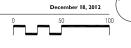


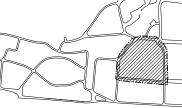






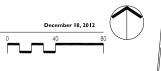
Section D - Center Front - Map 2 Lots 443-718

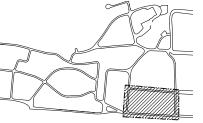


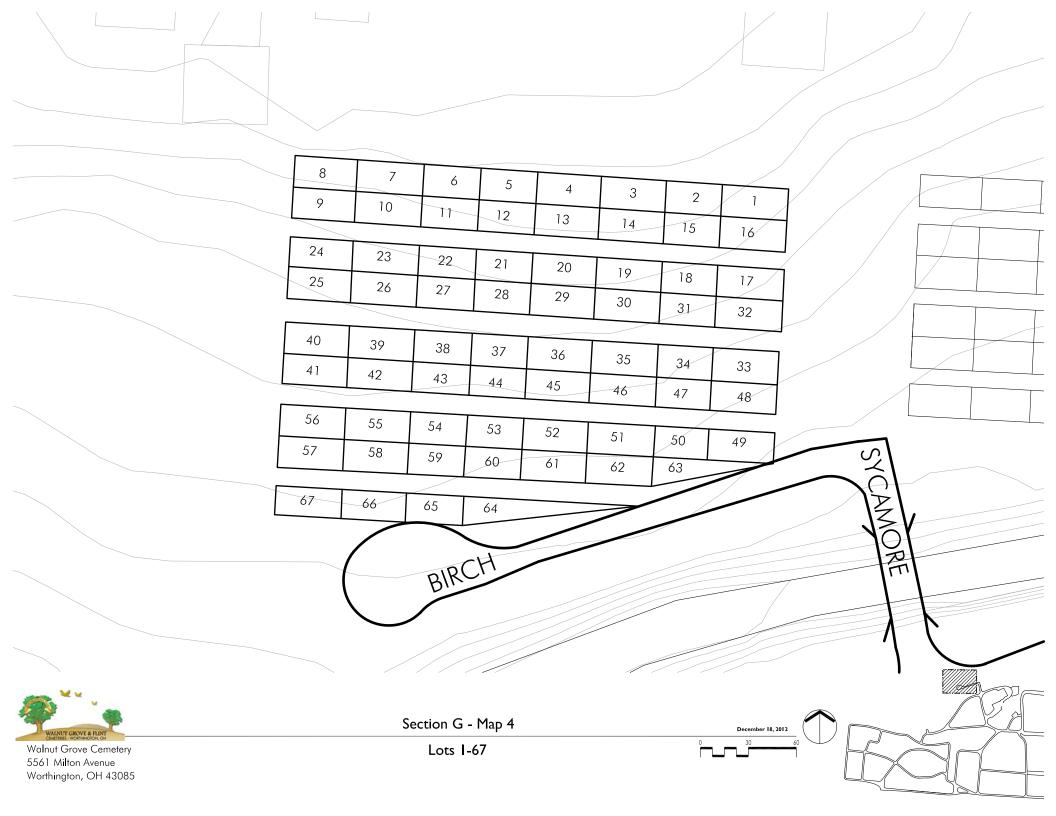


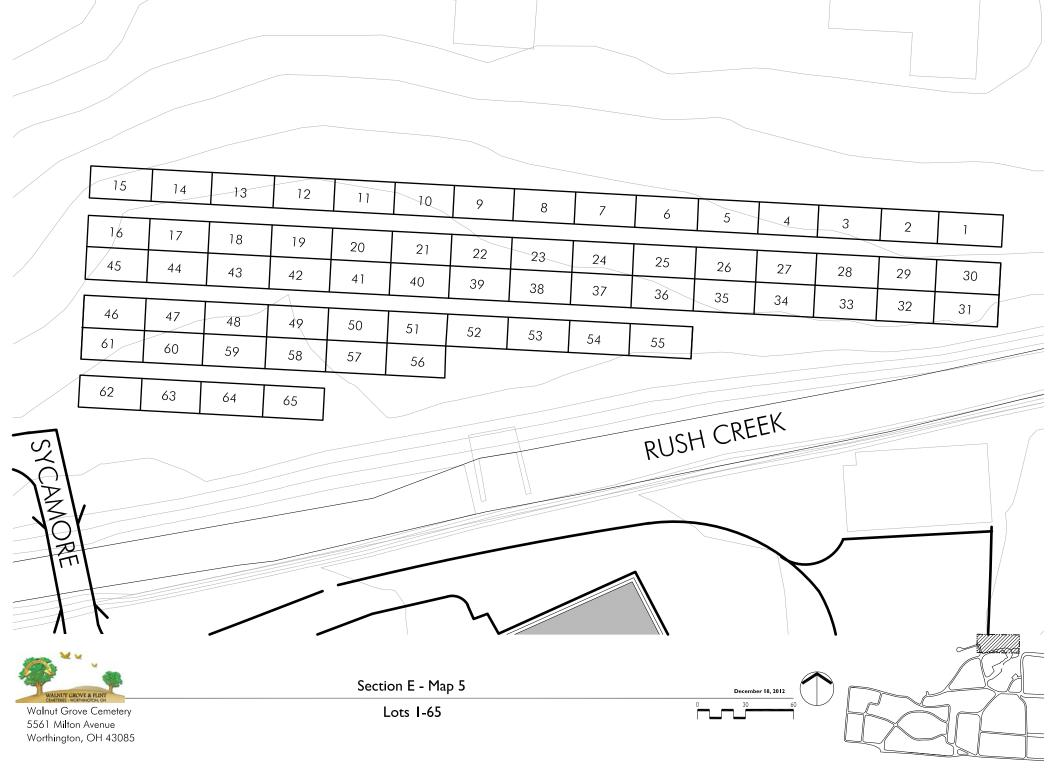














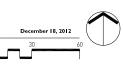


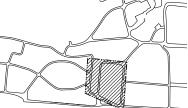




Section D - McGuiniff - Map 8

Lots 117-266 Section D I-19, Section B 302-319





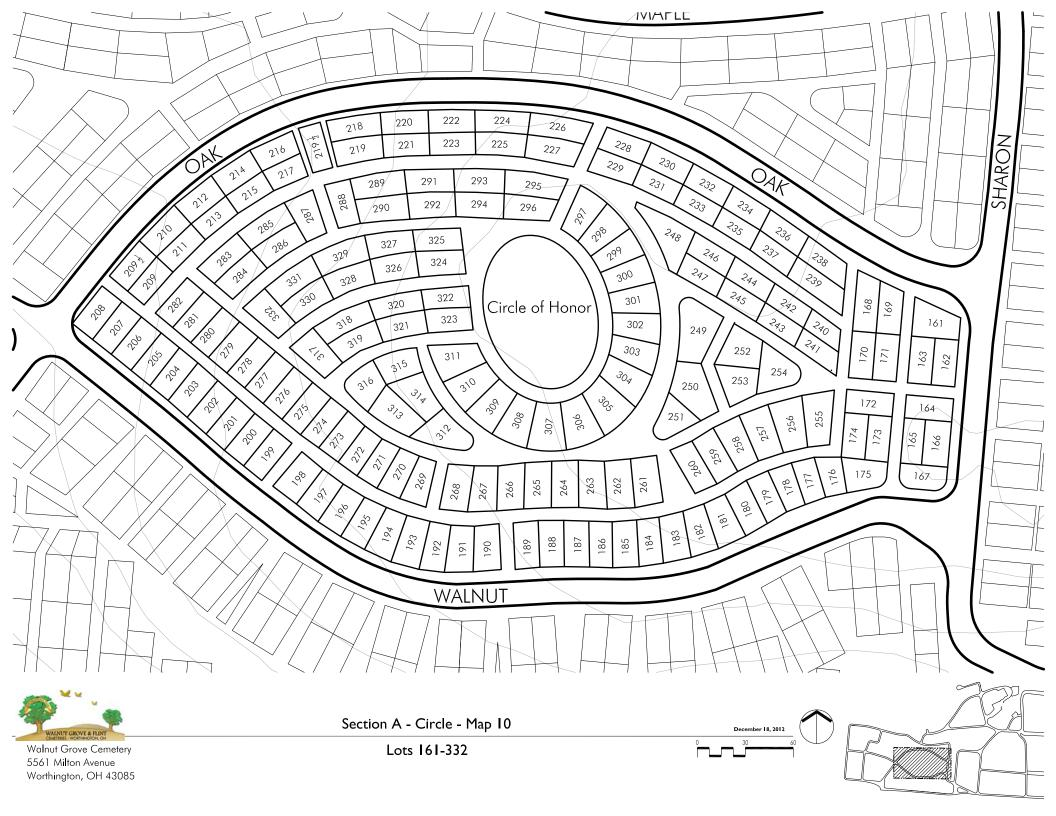




Worthington, OH 43085







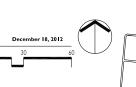






Section C - South Side Part 2 - Map 12

Section A 359-384, Section B 197-207, Section C 20-89



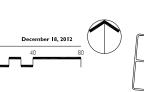






Section A - Flat Iron and North Bank Part 2 - Map 13

Lots 401-547, 61  $\frac{1}{2}$ -76  $\frac{1}{2}$ 















Section A 708-725, Section B I-17,27-34, 53-59, 77-82, 320-347 **Section C 186-238** 

